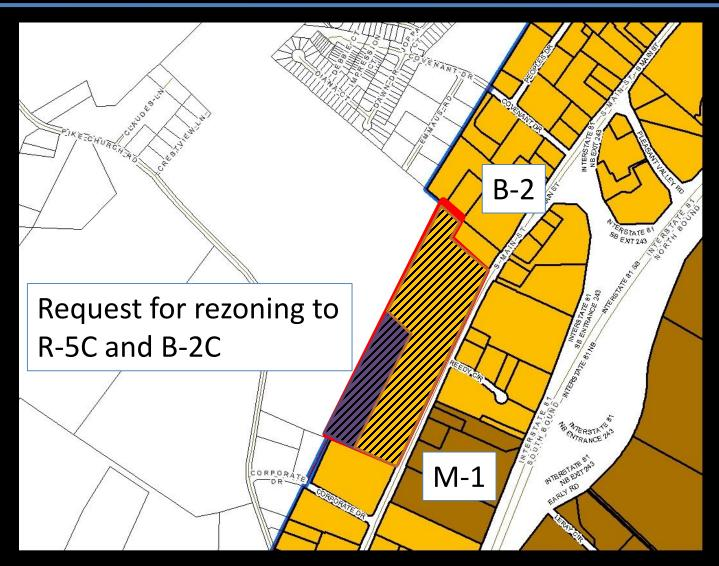


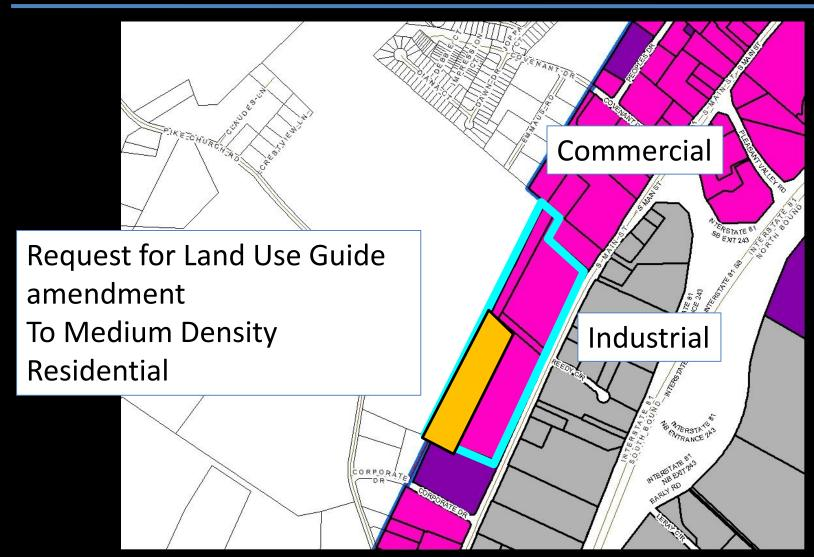
1. Amend the Comprehensive Plan's Land Use Guide map within Chapter 6 Land Use & Development Quality by amending +/- 5.54 acres of land from the Commercial designation to Medium Density Residential.

2. Rezone +/- 5.54 acres from B-2, General Business District to R-5C, High Density Residential District Conditional and to rezone +/- 20.76 acres from B-2, General Business District to B-2C, General Business District Conditional.

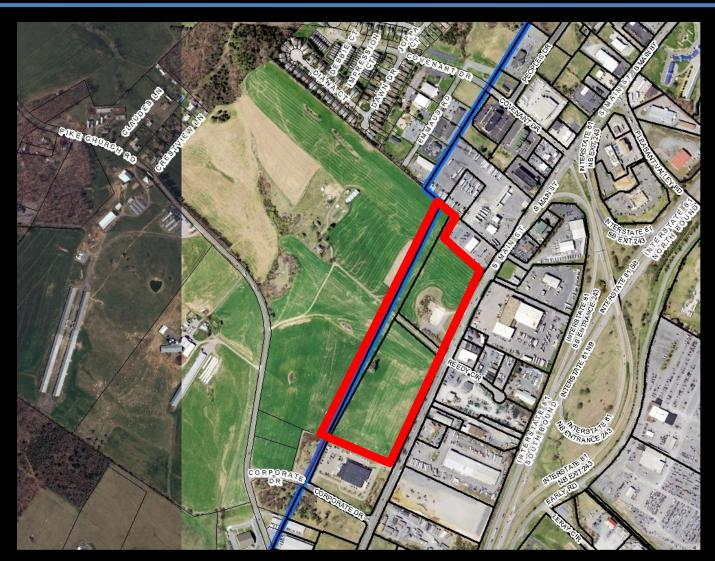
















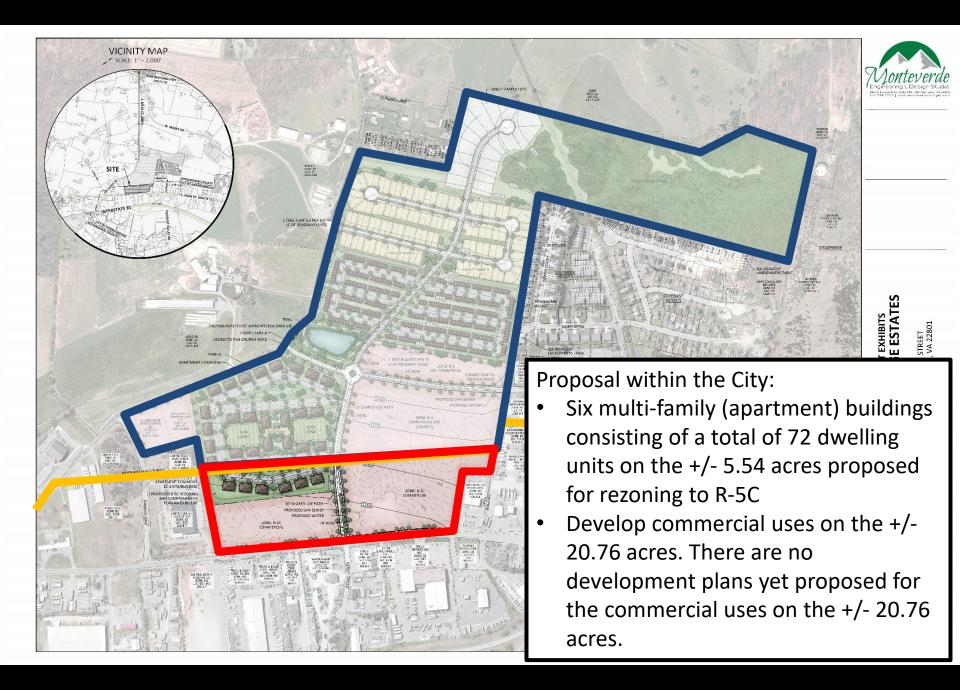


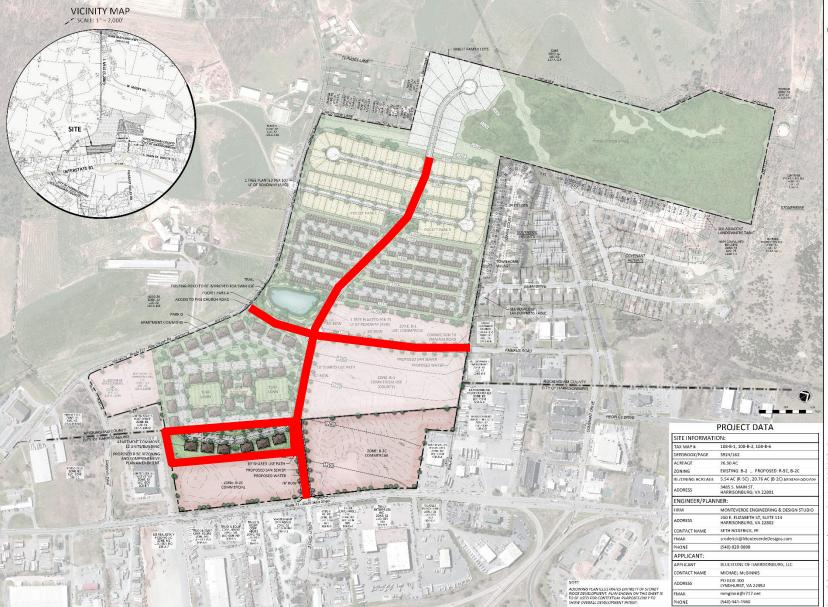
(Above) Looking west of South Main St. (Below) Looking east of South Main St.













DEVELOPMENT EXHIBITS STONEY RIDGE ESTATES

3485 S. MAIN STREET HARRISONBURG, VA 22801

PRELIMINARY ISSUE NOT FOR CONSTRUCTION

DEVELOPMENT PLAN (FULL SITE)

 Project number:
 180300

 Date:
 December 4, 2020

 Drawn by:
 JWE

 Checked by:
 SR0

EXHIBIT B

Scale:

47

Proffers

- 1. Residential Uses associated with R-5C zoning district shall be limited to a maximum of 72 units.
- 2. A shared use path, measuring at least 10-feet in width, shall be constructed adjacent and concurrent with the main entry road between S Main St and the City-County line, connecting to the shared use path located on the County side of the development.
- 3. A minimum of two (2) pedestrian connections, inclusive of the shared-use path referenced in Proffer #2, will be made between the residential and business components of the developments. Pedestrian connections shall be constructed concurrently with on-site development.





DEVELOPMENT EXHIBITS STONEY RIDGE ESTATES

3485 S. MAIN STREET HARRISONBURG, VA 22801

1 EURSTAT TIMMFHIS 194200	No.	Description	Date
	1	CHYSTAIT COMMUNIS	1/4/300

DEVELOPMENT PLAN (CITY)

Date: Drawn by

EXHIBIT C

134 UNITS (24 UNTS/AC)

72 UNITS (13 UNITS/AC)

COMMERCIAL

COMMERCIAL & MED. DENSITY RES.

521*

MAX. DENSITY PROPOSED

EXISTING LAND USE

PROPOSED LAND USE

RONT SETBACK

SIDE SETBACK

REAR SETBACK

MAXIMUM STORIES

MAXIMUM HEIGHT

MOTE:

1. DEVELOPMENT PLAN SHOWN ON THIS PASE SHALL BE USED FOR CONCEPTUAL PURPOSES ONLY AND IS SHOWN TO ALLOSTATE DESIGN INVEST, PROFER LANDLINGE INCLUDED WITH THIS SECONE APPLICATION SHALL SUPERSCE ANY POTENTAL CONFLICTS SHOWN HEREW.

* THE MANUALIAN MUNICIPED OF STODICS AND YOU DESCRIP

ZONING DATA NOTE:

"THE MAXIMUM NUMBER OF STORIES AND/OR HEIG DADVIAL PATH MAY OR MAY OF HERDOGO WITHIN KOW.

12' INGRESS 3' 5' DRIVE LANE MIN WALK

40' ROAD 2 DRIVE LANES AND ONE TURN LANE

COMPREHENSIVE PLAN DESIGNATION

AREA & DIMENSIONAL REGULATIONS - MULTIFAMILY:

ADDRESS

ΕΜΔΙΙ

PHONE

CONTACT NA

APPLICANT:

CONTACT NAME

APPLICANT

ADDRESS

EMAIL

PHONE

HARRISONBURG, VA 22802

sroderick@MonteverdeDesigns.com

BLUESTONE OF HARRISONBURG, LLC

SETH RODERICK, PE

MICHAEL McGINNIS

PO BOX 300 LYNDHURST, VA 22952

mmginnis@r717.net

(540) 941-1980

(540) 820-0898

- Proffers 4 through 12 include mitigations and improvements recommended by the Traffic Impact Analysis (TIA) and match almost verbatim the Street Improvement Agreement dated September 9, 2020
 - The TIA evaluated the entire development in the City and Rockingham Co.

"Exit 243 Interchange Cost Contribution and Escrow Agreement"

ZONING DATA NOTE:

* THE MAXIMUM NUMBER OF STORIES AND/OR HEIGHT OF MULTI-FAMILY BUILDINGS MAY BE INCREASED BY SPECIAL USE PERMITS AS SET FORTH IN CITY CODE.

12' INGRESS 3' 5' DRIVE LANE AVIN WALK

MAX. DENSITY PROPOSED

EXISTING LAND USE

FRONT SETBACK

MAXIMUM STORIES

MAXIMUM HEIGHT

SIDE SETBACK

COMPREHENSIVE PLAN DESIGNATION

AREA & DIMENSIONAL REGULATIONS - MULTIFAMILY:

72 UNITS (13 UNITS/AC)

COMMERCIAL & MED, DENSITY RES.

10'

10

25'

ΕΜΔΙΙ

PHONE

APPLICANT:

CONTACT NAME

APPLICANT

ADDRESS

EMAIL

PHONE



DEVELOPMENT EXHIBITS STONEY RIDGE ESTATES

3485 S. MAIN STREET HARRISONBURG, VA 22801

		Description STATE COMMENTS	Date 1/4/3021		
4709					
010		VINARY ISSU CONSTRUC			
	DEVELOPMENT PLAN (CITY)				
\neg	Project number:		180300		
	Date:	Decemi	per 4, 2020		
-	Drawn by:		JWE		

18030C er 4, 2020 JWE SRO

EXHIBIT C

HARRISONBURG, VA 22802

sroderick@MonteverdeDesigns.com

SETH RODERICK, PE

MICHAEL MCGINNIS

mmginnis@r717.net

(540) 941-1980

PO BOX 300 LYNDHURST, VA 22952

(540) 820-0898

Recommendation

Staff and Planning Commission (7-0) recommends approval of the requests to amend the Comprehensive Plan's Land Use Guide and to rezone the properties as described.