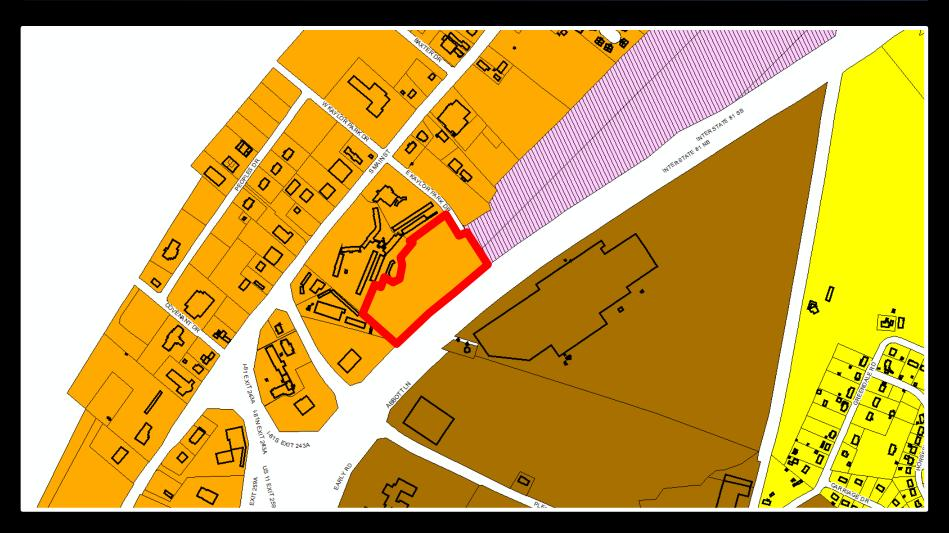
Special Use Permit – 145 E Kaylor Park Dr. Warehousing & Storage in B-2

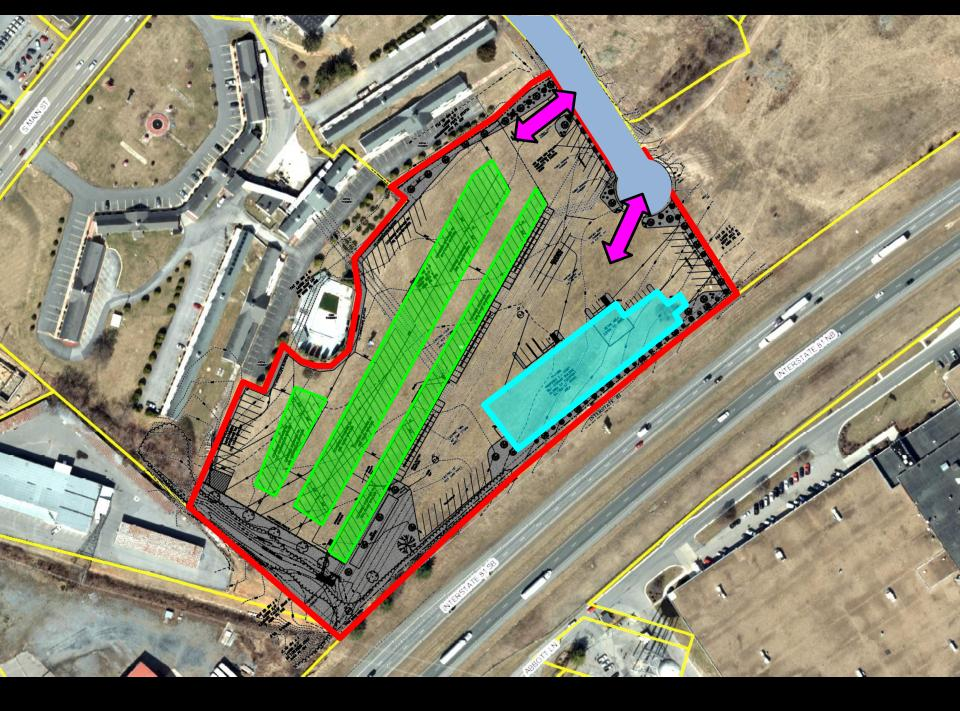


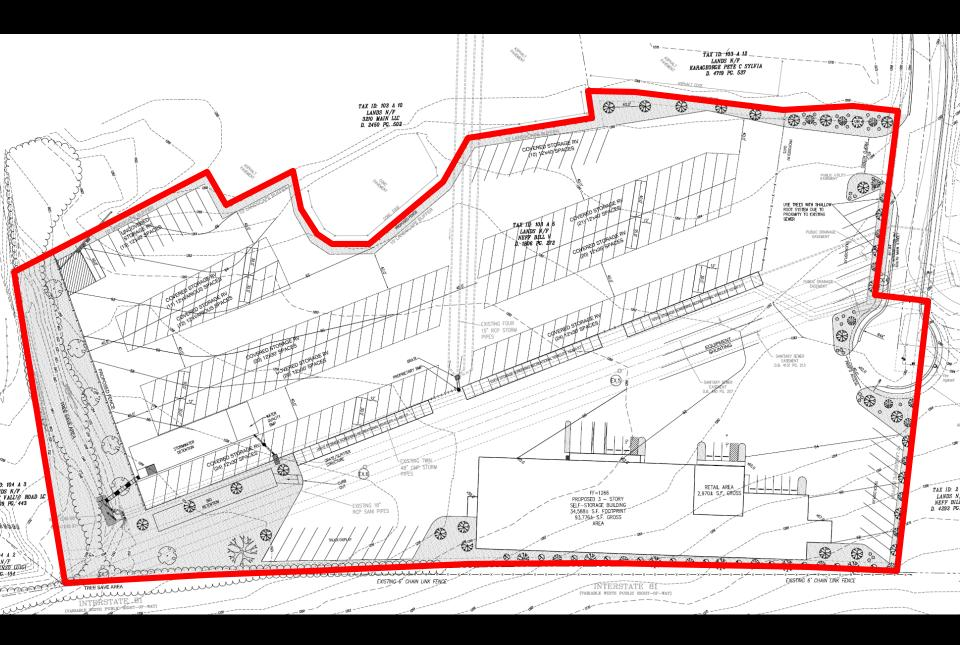




















Libertyville, IL





Minneapolis, MN



- The responsibility to construct East Kaylor Park Drive.
- Existing advertising signage on the subject site.
- Obligations related to the planned continuation of the Bluestone Trail.

Section 10-3-125 (b) (2) states: "...the proposed use shall be adequately served by essential public services such as streets, drainage facilities, fire protection, and public water and sewer facilities."



DCSM Section 3.4.1.1 Requires: "Where a shared used path bisects a property as indicated in any Cityadopted plans, the applicantowner shall create a public access easement maintaining connectivity with adjoining properties in order to facilitate planning for and construction of shared use path facilities."

ASANT VALLEY

MASSANUTTEN

ALLEY ES

SMAINST

Every reason made to ass these maps The City of H no liability ar these maps of ARE PROV WARRANTY either expre including, bu implied

ING EDWARDS W

STONE SPRING ES

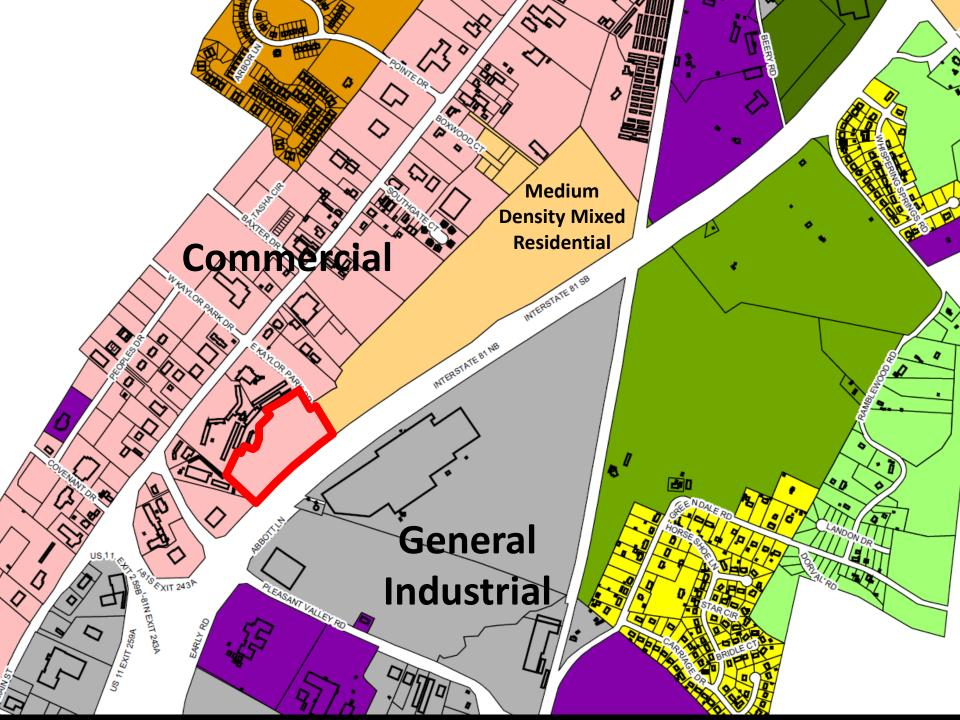
Purcell Park

Ramblewood Road Ballfields

GREENDALE RD

BLAZE CT

STAR CIR



Recommendation

- Staff and Planning Commission (7-0)recommend approving the SUP with thefollowing two conditions:
- 1. Any warehousing or storage facility developed on site shall be substantially the same as the proposed U-Haul Moving and Storage Store as presented in the application (Note: This condition does not bind them to the hours of operation noted within the application.)
- 2. East Kaylor Park Drive must be completely constructed and accepted by the City prior to issuance of any Certificate of Occupancy.

